

CODE ENFORCEMENT DIVISION P.O. Box "S" Gulfport, MS 39502 Phone: 228-868-5718 Gulfport Police Department 2220 15th St. Gulfport, MS 39501

Date: February 9, 2023

TO: Bidding Contractors FROM: Code Enforcement

RE: Bid Request on Parcels listed below – Bids to be accepted Wednesday, <u>02/22/2023</u> by <u>1:30 P.M</u>. If any questions, contact our office at (228) 868-5718.

NOTE:

- On all Demolitions, the net proceeds (after deducting expenses) resulting from the sale of salvageable and/or valuable materials shall be properly remitted with such a report of such sale or transactions including amounts deducted as itemized expenses. All Commercial Demolitions require asbestos abatement in order to obtain demolition permit.
- > Demolition permit required on sheds and all structures.
- > It is the responsibility of the contractor/bidder to provide his/her own Liability Insurance, as well as any and all Worker's Compensation Insurance as may be required by Law.
- Bids to be accepted from 8:30A.M. until 1:30 P.M. on the date of Bid Opening only. Parcel Numbers must accommodate bid. Incomplete Bids will not be accepted, and must be submitted in the order as listed below.
- > In the event of a Bid Proposal tie on a Parcel, the Bid Proposal will be awarded to the Contractor with the earliest time stamp on his sealed bid package on the day of bidding.

Parcel:	Parcel Number:	Legal Description:	Address:
1	0711K-03-016.001	LOTS 1-8 INC & LOTS 18-22 INC BLK 5PARKWAY ADD	1111 FOURNIER AVE 9
Corrective Action:	REMOVE/HAUL OFF	ALL TRASH & DEBRIS, OBTAIN PERMIT/D	DEMOLISH STRUCTURE
Owner: WH LLC	IITE SANDS MHC	CEO: Tyler Wales	Case #: 10795
Parcel:	Parcel Number:	Legal Description:	Address:
2	0711H-01-053.000	913/72 LOTS 23 & 24 BLK 7 SEA VIEW ADD	20TH ST
Corrective Action:	REMOVE/HAUL OFF	ALL TRASH & DEBRIS, OBTAIN PERMIT/D	DEMOLISH STRUCTURE
Owner: RA	CKLEY MARIE	CEO: Tyler Wales	Case #: 10808
Parcel:	Parcel Number:	Legal Description:	Address:
3	0711H-01-044.000	LOTS 13 & 14 LESS N 50 FT BLK. 7 SEA VIEW ADD. & N 50 FT OF LOTS 13 & 14 BLK 7 SEA VIEW ADD	3530 20TH ST
Corrective Action:	CUT & CLEAN THE P REMOVE/HAUL OFF	ROPERTY, REMOVE ALL WEEDS, VINES, ALL TRASH & DEBRIS, OBTAIN PERMIT/L	LIMBS & DOWN TREES, DEMOLISH STRUCTURE
	MES ANNIE BELL	CEO: Tyler Wales	Case #: 10809
Parcel:	Parcel Number:	Legal Description:	Address:
4	0710N-03-031.000	LOTS 5 TO 8 INC BLK 7 KENELSWORTH PARK SEC 31-7-11	2920 55TH AVE
Corrective Action:	REMOVE/HAUL OFF	ALL TRASH & DEBRIS, REMOVE AND HAI	UL OFF TREE

Owner: ISP	PROPERTIES LLC	CEO: Tyler Wales	Case #: 10815
Parcel:	Parcel Number:	Legal Description:	Address:
5	0810E-01-005.000	N 1/2 OF LOTS 17 & 18	4622 EAST RAILROAD AVE
Corrective Action:	REMOVE/HAUL OFF	ALL TRASH & DEBRIS, OBTAIN PERMIT/D	DEMOLISH STRUCTURE
Owner: COBB GLENN		CEO: Tyler Wales	Case #: 10800
Parcel:	Parcel Number:	Legal Description:	Address:
6	0811C-03-064.000	LOTS 19 TO 24 INC BLK 49 ORIGINAL GULFPORT	24TH AVE
Corrective Action:	REMOVE/HAUL OFF	ALL TRASH & DEBRIS	1997年1月1日(1997年1月1日) 1997年年年月月日(1997年1月1日) 1997年年年月月日(1997年1月1日)
	IS CHKN LLC	CEO: Tyler Wales	Case #: 10819
Parcel:	Parcel Number:	Legal Description:	Address:
7	0810F-04-016.000	LOTS 1 & 2 BLK 314 NORTH GULFPORT SEC 27/28-7-11	2506 MADISON ST
Corrective Action:	CUT & CLEAN THE P REMOVE/HAUL OFF	ROPERTY, REMOVE ALL WEEDS, VINES, I ALL TRASH & DEBRIS, OBTAIN PERMIT/D	LIMBS & DOWN TREES, DEMOLISH STRUCTURE
	NER GERALD	CEO: Tyler Wales	Case #: 10855
Parcel:	Parcel Number:	Legal Description:	Address:
8	0810C-03-016.000	LOTS 10 TO 16 INC BLK 212 NORTH GULFPORT	8271 LOUISIANA AVE
Corrective	CUT & CLEAN THE P	ROPERTY, REMOVE ALL WEEDS, VINES, I	LIMBS & DOWN TREES,
Action:	REMOVE/HAUL OFF	ALL TRASH & DEBRIS, OBTAIN PERMIT/D	EMOLISH STRUCTURE
Owner: JAC	CK THEODORE -EST-	CEO: Josh Troutman	Case #: 10757
Parcel:	Parcel Number:	Legal Description:	Address:
9	1010G-01-012.000	BAYOU OAKS TLR PARK 10 AC BEG 72 FT S & 717.4 FT E OF NW COR OF SW1/4 OF SEC 29 ON S MAR OF SWITZER RD E ALONG RD 451 FT S 918.8 FT TO N MAR OF MAGNOLIA ST W ALONG RD 651 FT N 163.4 FT E 100 FT N 188.4 FT E 200 FT N 296 FT W 100 FT N 271 FT TO POB BEING P	1901 SWITZER RD
Corrective Action:	OBTAIN PERMIT/DEM & DEBRIS FOR LOTS	IOLISH STRUCTURE, REMOVE/HAUL OFF	FALL TRAILER RELATED TRASH
Owner: LOI			
INVESTME	NTS LLC	CEO: Jeremy Perry	Case #: 10836
Parcel:	Parcel Number:	Legal Description:	Address:
10	0808J-04-056.000	LOT 58 BLK 1 KERNS ADD TO BEL-	11606 KLEIN RD
a		AIRE SUBD PART 2	
Corrective Action:	REMOVE/HAUL OFF A	ROPERTY, REMOVE ALL WEEDS, VINES, I ALL TRASH & DEBRIS	LIMBS & DOWN TREES,
DOROTHY		CEO: Travis Johnson	Case #: 10722
Parcel:	Parcel Number:	Legal Description:	Address:
11	0808P-01-009.000	1 AC BEG 45 FT M/L S & 156 FT M/L W OF NW COR OF NE 1/4 OF SE 1/4 OF SEC 10-7-11 S 147.1 FT W 346.4 FT TO THREE RIVERS RD N ALONG RD 168 FT M/L TO S MAR OF DEDEAUX RD E ALONG RD 262.8 FT TO POB PART OF NW 1/4 OF SE 1/4 OF SEC 10-7-11	14165 DEDEAUX RD
Corrective Action:	CUT & CLEAN THE PE REMOVE/HAUL OFF A	ROPERTY, REMOVE ALL WEEDS, VINES, L ALL TRASH & DEBRIS	IMBS & DOWN TREES,

Parcel:	Parcel Number:	Legal Description:	Address:	
12	0708B-02-007.000	LOT 25 SPRING VALLEY SUBD.	12320 FOWLER AVE	
Corrective		ROPERTY, REMOVE ALL WEEDS, VINES, I		
Action:		ALL TRASH & DEBRIS, BOARD UP AND SE		
	EVETHAN SUSAN L &			
SHIPP FRA		CEO: Travis Johnson	Case #: 10838	
Parcel:	Parcel Number:	Legal Description:	Address:	
13	0808L-04-007.000	1.3 AC COM AT INTER OF W MAR OF	11493 HWY 49	
		HWY 49 & N LINE OF SEC 9 S 6 DG E		
		451.4 FT TO POB S 7 DG E 35 FT W 35 FT		
		N 1 DG E 18 FT N 88 DG W 115.2 FT S 1		
		DG W 160.5 FT N 87 DG W 308.2 FT N		
		161.1 FT E 457.9 FT TO POB PART OF		
		NW 1/4 OF NW 1/4 OF SEC 9-7-11		
Corrective	CUT & CLEAN THE P	ROPERTY, REMOVE ALL WEEDS, VINES, I	IMBS & DOWN TREES,	
Action:		ALL TRASH & DEBRIS, BOARD UP AND SE		
Owner: 114	87 HIGHWAY 49			
PROPERTY		CEO: Travis Johnson	Case #: 10797	
Parcel:	Parcel Number:	Legal Description:	Address:	
14	0910M-02-077.000	LOTS 38 TO 40 INC LESS N 50 FT BLK 6	700 GEORGIA ST	
		MANHATTEN ADD		
Corrective		ROPERTY, REMOVE ALL WEEDS, VINES, I		
Action:		ALL TRASH & DEBRIS, OBTAIN PERMIT/D	EMOLISH STRUCTURE	
	CK KEIANA &	CEO: Josh Troutman	Case #: 10778	
KEANDRA				
Parcel:	Parcel Number:	Legal Description:	Address:	
15	1010G-01-012.000	BAYOU OAKS TLR PARK 10 AC BEG 72	1901 SWITZER RD	
		FT S & 717.4 FT E OF NW COR OF SW1/4		
		OF SEC 29 ON S MAR OF SWITZER RD		
		OF SEC 29 ON S MAR OF SWITZER RD E ALONG RD 451 FT S 918.8 FT TO N		
		OF SEC 29 ON S MAR OF SWITZER RD E ALONG RD 451 FT S 918.8 FT TO N MAR OF MAGNOLIA ST W ALONG RD		
		OF SEC 29 ON S MAR OF SWITZER RD E ALONG RD 451 FT S 918.8 FT TO N MAR OF MAGNOLIA ST W ALONG RD 651 FT N 163.4 FT E 100 FT N 188.4 FT E		
		OF SEC 29 ON S MAR OF SWITZER RD E ALONG RD 451 FT S 918.8 FT TO N MAR OF MAGNOLIA ST W ALONG RD 651 FT N 163.4 FT E 100 FT N 188.4 FT E 200 FT N 296 FT W 100 FT N 271 FT TO		
		OF SEC 29 ON S MAR OF SWITZER RD E ALONG RD 451 FT S 918.8 FT TO N MAR OF MAGNOLIA ST W ALONG RD 651 FT N 163.4 FT E 100 FT N 188.4 FT E 200 FT N 296 FT W 100 FT N 271 FT TO POB BEING P		
Corrective		OF SEC 29 ON S MAR OF SWITZER RD E ALONG RD 451 FT S 918.8 FT TO N MAR OF MAGNOLIA ST W ALONG RD 651 FT N 163.4 FT E 100 FT N 188.4 FT E 200 FT N 296 FT W 100 FT N 271 FT TO POB BEING P 10LISH STRUCTURE, REMOVE/HAUL OFF	TALL TRAILER RELATED TRASH	
Action:	& DEBRIS FOR LOTS	OF SEC 29 ON S MAR OF SWITZER RD E ALONG RD 451 FT S 918.8 FT TO N MAR OF MAGNOLIA ST W ALONG RD 651 FT N 163.4 FT E 100 FT N 188.4 FT E 200 FT N 296 FT W 100 FT N 271 FT TO POB BEING P 10LISH STRUCTURE, REMOVE/HAUL OFF	ALL TRAILER RELATED TRASH	
	& DEBRIS FOR LOTS	OF SEC 29 ON S MAR OF SWITZER RD E ALONG RD 451 FT S 918.8 FT TO N MAR OF MAGNOLIA ST W ALONG RD 651 FT N 163.4 FT E 100 FT N 188.4 FT E 200 FT N 296 FT W 100 FT N 271 FT TO POB BEING P 10LISH STRUCTURE, REMOVE/HAUL OFF	Case #:	


PARCEL 1: 1111 FOURNIER AVE 9 - 0711K-03-016.001

ŝ,

*

÷.,

۰.



PARCEL 2: 20TH ST - 0711H-01-053.000

Ĩ

1.

\$.

۰.,



PARCEL 3: 3530 20TH ST - 0711H-01-044.000

L

\$ 4

٤.



PARCEL 4: 2920 55TH AVE - 0710N-03-031.000


L

\$.



PARCEL 5: 4622 EAST RAILROAD AVE - 0810E-01-005.000


\$.



PARCEL 6: 24TH AVE - 0811C-03-064.000

L.

۰ د



PARCEL 7: 2506 MADISON ST - 0810F-04-016.000

5



PARCEL 8: 8271 LOUISIANA AVE - 0810C-03-016.000



PARCEL 9: 1901 SWITZER RD - 1010G-01-012.000 (LOTS 58, 59, 61, 62 & 92)

1

÷ •



















92

PARCEL 10: 11606 KLEIN RD - 0808J-04-056.000

ı



PARCEL 11: 14165 DEDEAUX RD - 0808P-01-009.000



PARCEL 12: 12320 FOWLER AVE - 0708B-02-007.000




PARCEL 13: 11493 HWY 49 - 0808L-04-007.000

.



PARCEL 14: 700 GEORGIA ST - 0910M-02-077.000



PARCEL 15: 1901 SWITZER RD - 1010G-01-012.000 (LOTS 69, 7, 8, 12, 13)















13



We / I the contractor, licensed as:

in the City of Gulfport, do hereby bid for Lot Clean-Up/Demolition.

- One parcel per sheet with itemized bid amounts per violations. **Individual itemized bid amounts subject to removal pending completion by property owner**
- Contractors do not have to bid on all parcels.
- Bids must be submitted in Parcel numerical order as listed on the Bid Package Summary.
- Any Bid Proposal for Demolition require Contactor to acquire Building Permit and comply with all Building Code inspections prior to submitting for completion and payment.
- All bids must be in a sealed envelope and returned to the City of Gulfport Urban Development Administrative Assistant/Building Official or designated City employee. Bids are accepted from 8:30AM until 1:30PM on day of bidding only.

Parcel #:	1	Parcel ID:	0711K-03-	016.001
Address:	1111 FOURNIER AVE 9	Owner:	WHITE SAI	NDS MHC LLC
Legal Desc:	LOTS 1-8 INC & LOTS 18-22 IN	C BLK 5PARKWAY A	DD	
Case #:	10795	CE Officer:	Tyler Wale	25
Itemized Viol	lations:			Amount of Bid:
REMOVE/HA	UL OFF ALL TRASH & DEBRIS			\$
OBTAIN PERM	MIT/DEMOLISH STRUCTURE			\$
				\$
				\$
				\$
				\$
				\$
				\$
		Total B	id Amount:	\$

Contractor's Signature

Date



We / I the contractor, licensed as:

in the City of Gulfport, do hereby bid for Lot Clean-Up/Demolition.

- One parcel per sheet with itemized bid amounts per violations. **Individual itemized bid amounts subject to removal pending completion by property owner**
- Contractors do not have to bid on all parcels.
- Bids must be submitted in Parcel numerical order as listed on the Bid Package Summary.
- Any Bid Proposal for Demolition require Contactor to acquire Building Permit and comply with all Building Code inspections prior to submitting for completion and payment.
- All bids must be in a sealed envelope and returned to the City of Gulfport Urban Development Administrative Assistant/Building Official or designated City employee. Bids are accepted from 8:30AM until 1:30PM on day of bidding only.

Parcel #:	2	Parcel ID:	0711H-01-	-053.000
Address:	20TH ST	Owner:	RACKLEY N	MARIE
Legal Desc:	913/72 LOTS 23 & 24	BLK 7 SEA VIEW ADD		
Case #:	10808	CE Officer:	Tyler Wale	25
Itemized Viol	ations:	Charles and the second after		Amount of Bid:
REMOVE/HA	UL OFF ALL TRASH & DE	BRIS		\$
OBTAIN PERM	MIT/DEMOLISH STRUCTU	JRE		\$
				\$
				\$
				\$
				\$
				\$
				\$
		Total B	id Amount:	\$

Contractor's Signature

Date



We / I the contractor, licensed as:

in the City of Gulfport, do hereby bid for Lot Clean-Up/Demolition.

- One parcel per sheet with itemized bid amounts per violations. **Individual itemized bid amounts subject to removal pending completion by property owner**
- Contractors do not have to bid on all parcels.
- Bids must be submitted in Parcel numerical order as listed on the Bid Package Summary.
- Any Bid Proposal for Demolition require Contactor to acquire Building Permit and comply with all Building Code inspections prior to submitting for completion and payment.
- All bids must be in a sealed envelope and returned to the City of Gulfport Urban Development Administrative Assistant/Building Official or designated City employee. Bids are accepted from 8:30AM until 1:30PM on day of bidding only.

Parcel #:	3	Parcel ID:	0711H-01-044.000	
Address:	3530 20TH ST	Owner:	JAMES AN	NIE BELL MRS
Legal Desc:	LOTS 13 & 14 LESS N 50 FT BLK. VIEW ADD	7 SEA VIEW ADD.	& N 50 FT OF	LOTS 13 & 14 BLK 7 SE
Case #:	10809	CE Officer:	Tyler Wale	25
Itemized Viol	ations:			Amount of Bid:
CUT & CLEAN	THE PROPERTY			\$
REMOVE ALL	\$			
REMOVE/HA	JL OFF ALL TRASH & DEBRIS			\$
OBTAIN PERM	1IT/DEMOLISH STRUCTURE			\$
				\$
				\$
				\$
				\$
		Total B	id Amount:	\$

Contractor's Signature

Date



We / I the contractor, licensed as:

in the City of Gulfport, do hereby bid for Lot Clean-Up/Demolition.

- One parcel per sheet with itemized bid amounts per violations. **Individual itemized bid amounts subject to removal pending completion by property owner**
- Contractors do not have to bid on all parcels.
- Bids must be submitted in Parcel numerical order as listed on the Bid Package Summary.
- Any Bid Proposal for Demolition require Contactor to acquire Building Permit and comply with all Building Code inspections prior to submitting for completion and payment.
- All bids must be in a sealed envelope and returned to the City of Gulfport Urban Development Administrative Assistant/Building Official or designated City employee. Bids are accepted from 8:30AM until 1:30PM on day of bidding only.

Parcel #:	4	Parcel ID:	0710N-03-	-031.000
Address:	2920 55TH AVE	Owner:	ISP PROPE	RTIES LLC
Legal Desc:	LOTS 5 TO 8 INC BLK 7 KEN	NELSWORTH PARK SEC 3	1-7-11	
Case #:	10815	CE Officer: Tyler Wales		
Itemized Vio	lations:			Amount of Bid:
REMOVE/HA	UL OFF ALL TRASH & DEBRIS			\$
REMOVE AN	D HAUL OFF TREE			\$
				\$
				\$
				\$
				\$
				\$
				\$
		Total B	id Amount:	\$

Contractor's Signature

Date



We / I the contractor, licensed as:

in the City of Gulfport, do hereby bid for Lot Clean-Up/Demolition.

- One parcel per sheet with itemized bid amounts per violations. **Individual itemized bid amounts subject to removal pending completion by property owner**
- Contractors do not have to bid on all parcels.
- Bids must be submitted in Parcel numerical order as listed on the Bid Package Summary.
- Any Bid Proposal for Demolition require Contactor to acquire Building Permit and comply with all Building Code inspections prior to submitting for completion and payment.
- All bids must be in a sealed envelope and returned to the City of Gulfport Urban Development Administrative Assistant/Building Official or designated City employee. Bids are accepted from 8:30AM until 1:30PM on day of bidding only.

Parcel #:	5	Parcel ID:	0810E-01-	-005.000
Address:	4622 EAST RAILROAD AVE	Owner:	COBB GLE	NN
Legal Desc:	N 1/2 OF LOTS 17 & 18			
Case #:	10800	CE Officer:	Tyler Wale	25
Itemized Viol	ations:			Amount of Bid:
REMOVE/HA	UL OFF ALL TRASH & DEBRIS			\$
OBTAIN PERM	MIT/DEMOLISH STRUCTURE			\$
0				\$
				\$
				\$
				\$
				\$
				\$
		Total B	d Amount:	\$

Contractor's Signature

Date



We / I the contractor, licensed as:

in the City of Gulfport, do hereby bid for Lot Clean-Up/Demolition.

- One parcel per sheet with itemized bid amounts per violations. **Individual itemized bid amounts subject to removal pending completion by property owner**
- Contractors do not have to bid on all parcels.
- Bids must be submitted in Parcel numerical order as listed on the Bid Package Summary.
- Any Bid Proposal for Demolition require Contactor to acquire Building Permit and comply with all Building Code inspections prior to submitting for completion and payment.
- All bids must be in a sealed envelope and returned to the City of Gulfport Urban Development Administrative Assistant/Building Official or designated City employee. Bids are accepted from 8:30AM until 1:30PM on day of bidding only.

Parcel #:	6	Parcel ID:	0811C-03-	064.000
Address:	24TH AVE	Owner:	FRIS CHKN	LLC
Legal Desc:	LOTS 19 TO 24 INC BLK	49 ORIGINAL GULFPORT		
Case #:	10819	CE Officer:	Tyler Wale	25
Itemized Viol	ations:			Amount of Bid:
REMOVE/HA	UL OFF ALL TRASH & DEBI	RIS		\$
				\$
	J			\$
				\$
				\$
				\$
				\$
				\$
		Total Bi	d Amount:	\$

Contractor's Signature

Date



We / I the contractor, licensed as:

in the City of Gulfport, do hereby bid for Lot Clean-Up/Demolition.

- One parcel per sheet with itemized bid amounts per violations. **Individual itemized bid amounts subject to removal pending completion by property owner**
- Contractors do not have to bid on all parcels.
- Bids must be submitted in Parcel numerical order as listed on the Bid Package Summary.
- Any Bid Proposal for Demolition require Contactor to acquire Building Permit and comply with all Building Code inspections prior to submitting for completion and payment.
- All bids must be in a sealed envelope and returned to the City of Gulfport Urban Development Administrative Assistant/Building Official or designated City employee. Bids are accepted from 8:30AM until 1:30PM on day of bidding only.

Parcel #:	7	Parcel ID:	0810F-04-	016.000
Address:	2506 MADISON ST	Owner:	TINNER G	ERALD
Legal Desc:	LOTS 1 & 2 BLK 314 NORTH	GULFPORT SEC 27/2	8-7-11	
Case #:	10855	CE Officer:	Tyler Wale	25
Itemized Viol	ations:			Amount of Bid:
CUT & CLEAN	I THE PROPERTY			\$
REMOVE ALL	\$			
REMOVE/HA	UL OFF ALL TRASH & DEBRIS			\$
OBTAIN PERM	AIT/DEMOLISH STRUCTURE			\$
				\$
				\$
				\$
				\$
14		Total	Bid Amount:	\$

Contractor's Signature

Date



We / I the contractor, licensed as:

in the City of Gulfport, do hereby bid for Lot Clean-Up/Demolition.

- One parcel per sheet with itemized bid amounts per violations. **Individual itemized bid amounts subject to removal pending completion by property owner**
- Contractors do not have to bid on all parcels.
- Bids must be submitted in Parcel numerical order as listed on the Bid Package Summary.
- Any Bid Proposal for Demolition require Contactor to acquire Building Permit and comply with all Building Code inspections prior to submitting for completion and payment.
- All bids must be in a sealed envelope and returned to the City of Gulfport Urban Development Administrative Assistant/Building Official or designated City employee. Bids are accepted from 8:30AM until 1:30PM on day of bidding only.

Parcel #:	8	Parcel ID:	0810C-03-	016.000	
Address:	8271 LOUISIANA AVE	Owner:	JACK THEC	DORE -EST-	
Legal Desc:	LOTS 10 TO 16 INC BLK 212 N	ORTH GULFPORT			
Case #:	10757	CE Officer:	: Josh Troutman		
Itemized Viol	ations:			Amount of Bid:	
CUT & CLEAN	I THE PROPERTY			\$	
REMOVE ALL	WEEDS, VINES, LIMBS & DOWI	N TREES		\$	
REMOVE/HA	UL OFF ALL TRASH & DEBRIS			\$	
OBTAIN PERM	MIT/DEMOLISH STRUCTURE			\$	
				\$	
				\$	
				\$	
				\$	
		Total B	id Amount:	\$	

Contractor's Signature

Date



We / I the contractor, licensed as:

in the City of Gulfport, do hereby bid for Lot Clean-Up/Demolition.

- One parcel per sheet with itemized bid amounts per violations. **Individual itemized bid amounts subject to removal pending completion by property owner**
- Contractors do not have to bid on all parcels.
- Bids must be submitted in Parcel numerical order as listed on the Bid Package Summary.
- Any Bid Proposal for Demolition require Contactor to acquire Building Permit and comply with all Building Code inspections prior to submitting for completion and payment.
- All bids must be in a sealed envelope and returned to the City of Gulfport Urban Development Administrative Assistant/Building Official or designated City employee. Bids are accepted from 8:30AM until 1:30PM on day of bidding only.

Parcel #:	9	Parcel ID:	1010G-01-	012.000
Address:	1901 SWITZER RD 58	Owner:	LODESTAR	INVESTMENTS LLC
Legal Desc:	BAYOU OAKS TLR PARK 10 AC BEG 29 ON S MAR OF SWITZER RD E ALC ST W ALONG RD 651 FT N 163.4 FT 271 FT TO POB BEING P	ONG RD 451 FT 9	5 918.8 FT TC	N MAR OF MAGNOLIA
Case #:	10836	CE Officer:	Jeremy Per	rry
Itemized Viol	ations:			Amount of Bid:
OBTAIN PERM	MIT/DEMOLISH STRUCTURE			\$
REMOVE/HA 61, 62, AND 9	UL OFF ALL TRAILER RELATED TRASH	& DEBRIS FOR L	OTS 58, 59,	\$
				\$
				\$
				\$
				\$
		Total Bi	d Amount:	\$

Contractor's Signature

Date



We / I the contractor, licensed as:

in the City of Gulfport, do hereby bid for Lot Clean-Up/Demolition.

- One parcel per sheet with itemized bid amounts per violations. **Individual itemized bid amounts subject to removal pending completion by property owner**
- Contractors do not have to bid on all parcels.
- Bids must be submitted in Parcel numerical order as listed on the Bid Package Summary.
- Any Bid Proposal for Demolition require Contactor to acquire Building Permit and comply with all Building Code inspections prior to submitting for completion and payment.
- All bids must be in a sealed envelope and returned to the City of Gulfport Urban Development Administrative Assistant/Building Official or designated City employee. Bids are accepted from 8:30AM until 1:30PM on day of bidding only.

Parcel #:	10	Parcel ID:	0808J-04-056.000		
Address:	11606 KLEIN RD	Owner:	WELLS JULIAN B & DOROTHY M		
Legal Desc:	LOT 58 BLK 1 KERNS ADD TO				
Case #:	10722	CE Officer:	Travis Johnson		
Itemized Violations:				Amount of Bid:	
CUT & CLEAN	I THE PROPERTY			\$	
REMOVE ALL WEEDS, VINES, LIMBS & DOWN TREES			\$		
REMOVE/HAUL OFF ALL TRASH & DEBRIS			\$		
				\$	
				\$	
				\$	
				\$	
				\$	
		Total B	id Amount:	\$	

Contractor's Signature

Date



We / I the contractor, licensed as:

in the City of Gulfport, do hereby bid for Lot Clean-Up/Demolition.

- One parcel per sheet with itemized bid amounts per violations. **Individual itemized bid amounts subject to removal pending completion by property owner**
- Contractors do not have to bid on all parcels.
- Bids must be submitted in Parcel numerical order as listed on the Bid Package Summary.
- Any Bid Proposal for Demolition require Contactor to acquire Building Permit and comply with all Building Code inspections prior to submitting for completion and payment.
- All bids must be in a sealed envelope and returned to the City of Gulfport Urban Development Administrative Assistant/Building Official or designated City employee. Bids are accepted from 8:30AM until 1:30PM on day of bidding only.

Parcel #:	11	Parcel ID:	0808P-01-009.000		
Address:	14165 DEDEAUX RD	Owner:	J & R PROPERTIES		
Legal Desc:	1 AC BEG 45 FT M/L S & 156 FT M/L W OF NW COR OF NE 1/4 OF SE 1/4 OF SEC 10-7- 11 S 147.1 FT W 346.4 FT TO THREE RIVERS RD N ALONG RD 168 FT M/L TO S MAR OF DEDEAUX RD E ALONG RD 262.8 FT TO POB PART OF NW 1/4 OF SE 1/4 OF SEC 10-7-1				
Case #:	10767	CE Officer:	Travis Johnson		
Itemized Viol	lations:			Amount of Bid:	
CUT & CLEAN THE PROPERTY			\$		
REMOVE ALL WEEDS, VINES, LIMBS & DOWN TREES			\$		
REMOVE/HA	REMOVE/HAUL OFF ALL TRASH & DEBRIS			\$	
				\$	
			\$		
				\$	
			\$		
				\$	
		Total Bi	d Amount:	\$	

Contractor's Signature

Date



We / I the contractor, licensed as:

in the City of Gulfport, do hereby bid for Lot Clean-Up/Demolition.

- One parcel per sheet with itemized bid amounts per violations. **Individual itemized bid amounts subject to removal pending completion by property owner**
- Contractors do not have to bid on all parcels.
- Bids must be submitted in Parcel numerical order as listed on the Bid Package Summary.
- Any Bid Proposal for Demolition require Contactor to acquire Building Permit and comply with all Building Code inspections prior to submitting for completion and payment.
- All bids must be in a sealed envelope and returned to the City of Gulfport Urban Development Administrative Assistant/Building Official or designated City employee. Bids are accepted from 8:30AM until 1:30PM on day of bidding only.

Parcel #:	12	Parcel ID:	0708B-02-007.000	
Address:	12320 FOWLER AVE	Owner:	TREVETHAN SUSAN L & SHIPP FRANK	
Legal Desc:	LOT 25 SPRING VALLEY SUBD.			
Case #:	10838	CE Officer:	Travis Johnson	
Itemized Violations:			Amount of Bid:	
CUT & CLEAN THE PROPERTY			\$	
REMOVE ALL WEEDS, VINES, LIMBS & DOWN TREES			\$	
REMOVE/HAUL OFF ALL TRASH & DEBRIS			\$	
BOARD UP AND SECURE OPENINGS				\$
				\$
				\$
				\$
				\$
		Total B	id Amount:	\$

Contractor's Signature

Date



5,7

Police Department – Code Enforcement Contractor Bid Proposals Lot Clean-Up / Demolition

We / I the contractor, licensed as:

in the City of Gulfport, do hereby bid for Lot Clean-Up/Demolition.

- One parcel per sheet with itemized bid amounts per violations. **Individual itemized bid amounts subject to removal pending completion by property owner**
- Contractors do not have to bid on all parcels.
- Bids must be submitted in Parcel numerical order as listed on the Bid Package Summary.
- Any Bid Proposal for Demolition require Contactor to acquire Building Permit and comply with all Building Code inspections prior to submitting for completion and payment.
- All bids must be in a sealed envelope and returned to the City of Gulfport Urban Development Administrative Assistant/Building Official or designated City employee. Bids are accepted from 8:30AM until 1:30PM on day of bidding only.

Parcel #:	13	Parcel ID:	0808L-04-007.000		
Address:	11493 HWY 49	Owner:	11487 HIGHWAY 49 PROPERTY LLC		
Legal Desc:	1.3 AC COM AT INTER OF W MAR C POB S 7 DG E 35 FT W 35 FT N 1 DG 87 DG W 308.2 FT N 161.1 FT E 457 9-7-11	G E 18 FT N 88 D	G W 115.2 F	T S 1 DG W 160.5 FT N	
Case #:	10797	CE Officer:	ficer: Travis Johnson		
Itemized Viol	ations:			Amount of Bid:	
CUT & CLEAN THE PROPERTY			\$		
REMOVE ALL WEEDS, VINES, LIMBS & DOWN TREES			\$		
REMOVE/HAUL OFF ALL TRASH & DEBRIS			\$		
BOARD UP AND SECURE OPENINGS			\$		
				\$	
			\$		
				\$	
				\$	
		Total Bi	d Amount:	\$	



6 62

Police Department – Code Enforcement Contractor Bid Proposals Lot Clean-Up / Demolition

We / I the contractor, licensed as:

in the City of Gulfport, do hereby bid for Lot Clean-Up/Demolition.

- One parcel per sheet with itemized bid amounts per violations. **Individual itemized bid amounts subject to removal pending completion by property owner**
- Contractors do not have to bid on all parcels.
- Bids must be submitted in Parcel numerical order as listed on the Bid Package Summary.
- Any Bid Proposal for Demolition require Contactor to acquire Building Permit and comply with all Building Code inspections prior to submitting for completion and payment.
- All bids must be in a sealed envelope and returned to the City of Gulfport Urban Development Administrative Assistant/Building Official or designated City employee. Bids are accepted from 8:30AM until 1:30PM on day of bidding only.

Parcel #:	14	Parcel ID:	0910M-02-077.000	
Address:	700 GEORGIA ST	Owner:	LOCK KEIANA & KEANDRA	
Legal Desc:	LOTS 38 TO 40 INC LESS N 50 FT BLK 6 MANHATTEN ADD			
Case #:	10778	CE Officer:	Josh Troutman	
Itemized Viol	ations:			Amount of Bid:
CUT & CLEAN	THE PROPERTY			\$
REMOVE ALL WEEDS, VINES, LIMBS & DOWN TREES			\$	
REMOVE/HAUL OFF ALL TRASH & DEBRIS			\$	
OBTAIN PERMIT/DEMOLISH STRUCTURE			\$	
				\$
			\$	
			\$	
				\$
		Total E	id Amount:	\$

Contractor's Signature

Date



We / I the contractor, licensed as:

in the City of Gulfport, do hereby bid for Lot Clean-Up/Demolition.

- One parcel per sheet with itemized bid amounts per violations. **Individual itemized bid amounts subject to removal pending completion by property owner**
- Contractors do not have to bid on all parcels.
- Bids must be submitted in Parcel numerical order as listed on the Bid Package Summary.
- Any Bid Proposal for Demolition require Contactor to acquire Building Permit and comply with all Building Code inspections prior to submitting for completion and payment.
- All bids must be in a sealed envelope and returned to the City of Gulfport Urban Development Administrative Assistant/Building Official or designated City employee. Bids are accepted from 8:30AM until 1:30PM on day of bidding only.

Parcel #:	15	Parcel ID:	1010G-01-	012.000	
Address:	1901 SWITZER RD 69, 7, 8, 12, 13	Owner:	LODESTAR INVESTMENTS LLC		
Legal Desc:	Legal Desc: BAYOU OAKS TLR PARK 10 AC BEG 72 FT S & 717.4 FT E OF NW COR OF SW1/4 OF SE 29 ON S MAR OF SWITZER RD E ALONG RD 451 FT S 918.8 FT TO N MAR OF MAGNOL ST W ALONG RD 651 FT N 163.4 FT E 100 FT N 188.4 FT E 200 FT N 296 FT W 100 FT N 271 FT TO POB BEING P				
Case #:		CE Officer:	Jeremy Perry		
Itemized Violations:				Amount of Bid:	
OBTAIN PERMIT/DEMOLISH STRUCTURE				\$	
REMOVE/HAUL OFF ALL TRAILER RELATED TRASH & DEBRIS FOR LOTS 69, 7, 8, 12, 13				\$	
				\$	
				\$	
				\$	
				\$	
		Total Bio	Amount:	\$	

Contractor's Signature

Date